

#### **Poole Rocks MCZ**

# **Seasearch Site Surveys 2013**

This report summarises the results of surveys carried out during 2013 by Seasearch divers in the newly-designated Poole Rocks MCZ. The aim of the surveys was to continue to add detail of the habitats and species found within the area. Particular attention was paid to the Habitat and Species FOCI identified in the Ecological Guidance on the designation of MCZs, and to surveying undived sites within the area.

### Physical Features of the Area

The Poole Rocks recommended MCZ site is an inshore site of *ca.* 4km<sup>2</sup> lying just to the east of the entrance to Poole Harbour (image below taken from jncc.defra.gov.uk/mczmap):



The site consists of several small patches of reef (exposed rugged sandstone bedrock surrounded by medium to large boulders) at depths of 6-11m, rising to a height of 1-5m above the surrounding seabed of mixed sediment with cobbles and *Crepidula* beds. Unsurprisingly in sediment-dominated Poole Bay, the site is overlaid with a layer of silt which creates circalittoral conditions at infralittoral depths. There are many deep crevices in and around the boulders, providing cover for crustaceans and the large shoals of fish in the area, which have attracted human activities such as potting and angling.

#### **Features of the Marine Life**

The rocks are densely covered with short animal turf (dominated by encrusting and cushion sponges, bryozoans and hydroids) and foliose and filamentous red algae. Uncommon and/or protected species such as the native oyster


(Ostrea edulis) and Couch's goby (Gobius couchi) are regularly reported within this area, albeit in small numbers, whilst solitary pink sea fans (Eunicella verrucosa) have been recorded at similar habitats in Poole Bay. Large shoals of fish (usually bib, Trisopterus luscus, and pollack, Pollachius pollachius) are observed in the vicinity of the reefs, and various wrasse species (including Baillon's wrasse, Symphodus bailloni, a Lusitanean species that is becoming more common in the English Channel) build nests amongst the rocks. Black bream (Spondyliosoma cantharus) nests – areas of bedrock swept clean of the overlying silt - are frequently seen during the breeding season.





At least a dozen angling boats were observed over the patch reefs during our survey dive in May 2013 (above). Anecdotal reports have placed as many as 28 boats over a bream nesting area off Purbeck. There is no closed season for bream fishing in the Southern IFCA district.

Bream nests (above and below right), showing the cleared area with dense aggregations of eggs on the exposed bedrock (June 2013). The male is responsible for guarding the nest until the eggs hatch. At this stage, most of the fertile eggs have hatched or are very close to hatching, and only the dead ones (yellow or white in the close-up photo below left) remain.









Typical Poole Bay patch reef scenes – rugged bedrock outcrops with encrusting sponges, bryozoans and foliose red algae, with a surrounding seabed of silted Crepidula shells.

Native oysters (Ostrea edulis; one of the species FOCI for this MCZ) are regularly seen on dives in the Poole RocksMCZ, albeit in low numbers.





### **Human Uses**

Potting and intensive angling activities are attracted by the fish and crustacean populations; impacts in the form of lost fishing equipment (line, hooks, rope), ground tackle and other litter are often seen at this site.

#### **Benefits of Protection**

The circalittoral rocky reef habitat is characterised by high species diversity and the surrounding sediments of Poole Bay provide an important nursery ground. Local potting and angling activities would both indirectly benefit from an increased population in this area.

## **Acknowledgements**

This report has been compiled by Charlotte Bolton of the Dorset Wildlife Trust based on Seasearch survey records made by Lin Baldock, Alison Bessell, Charlotte Bolton, Jon Chamberlain, Emma Collins, Kathryn Dawson Hayes, Matt Doggett, James Lucey, Andy Marsh, Nick Owen, Fiona Tibbitt, Nigel Topham and Polly Whyte, and observation records made by Gordon Bird and John Parkin. Photos as credited; copyright is retained by the photographers. Seasearch would like to thank the volunteer divers for their records and also Mike Markey of Poole Diving www.poolediving.co.uk) for taking us to the sites.

Report published by Dorset Wildlife Trust (www.dorsetwildlifetrust.org.uk) for Seasearch (www.seasearch.org.uk).

# **Technical Appendix**

This Appendix contains more detailed information about the surveys undertaken and records made. It includes:

- dive details
- habitat sketches
- biotope list
- species list

The data has been entered into the Marine Recorder database and is available in Snapshot format on request.

### This Appendix contains more detailed information about Designated features and management approach:

**Broad Scale Habitats**: Subtidal mixed sediments (maintain in favourable condition); moderate energy circalittoral rock (maintain)

**Species FOCI**: Native oyster, *Ostrea edulis* (recover to favourable condition); Couch's goby, *Gobius couchi* (recover)

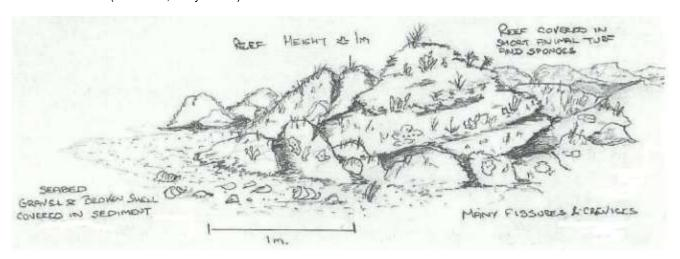
#### **Dive details**

Date	Site/Position	Surveyor(s)	Form(s)
18/05/2013	Patch reefs 50.694, -1.875	Lin Baldock, Alison Bessell, Emma Collins, James Lucey, Andy Marsh, Nick Owen, John Parkin, Nigel Topham	DT13/021, DT13/025, DT13/029, DT13/036, DT13/044, DT13/134
19/05/2013	"EA21" reef 50.686, -1.873	Emma Collins, James Lucey, Andy Marsh, John Parkin, Nigel Topham	DT13/031, DT13/038, DT13/136
01/06/2013	"EA18" reef 50.684, -1.885	Lin Baldock, Charlotte Bolton, Jon Chamberlain, Matt Doggett, Polly Whyte	DT13/051, DT13/132
30/06/2013	Lobster Rock 50.685, -1.893	Jen Ashworth, Kathryn Hayes, Fiona Tibbitt	DT13/057
06/08/2013	Pollack Rock 50.678, -1.889	Lin Baldock, Gordon Bird, James Lucey, Nigel Topham	DT13/072, DT13/074, DT13/100

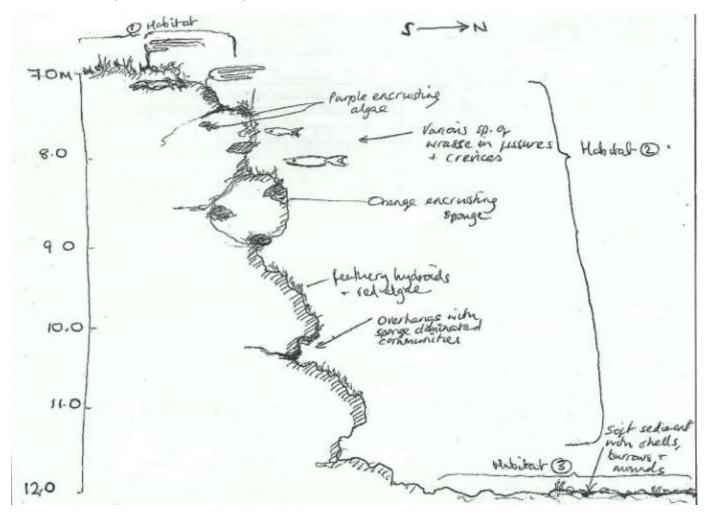


#### **Habitat sketches**

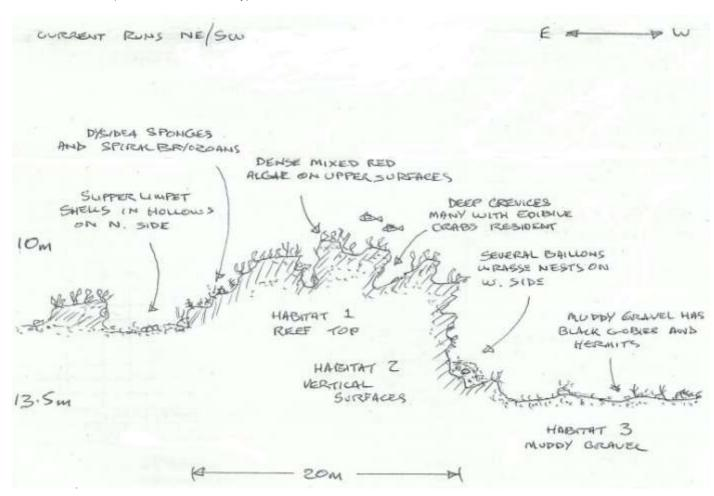
1. "EA21" reef (DT13/136; Andy Marsh)



2. Lobster Rock (DT13/057; Fiona Tibbitt)



#### 3. Pollack Rock (DT13/074; James Lucey)



### Sublittoral Habitats/Biotopes recorded

Description	MNCR 04.05 Biotope Code†	Location*
Circalittoral mixed sediment	SS.SMx.CMx	5
Circalittoral muddy sand	SS.SSa.CMuSa	1,3,4
Mixed faunal turf communities	CR.HCR.XFa	1,2,3,4
Sabellaria spinulosa encrusted circalittoral rock	CR.MCR.CSab.Sspi	1
Dense foliose red seaweeds on silty moderately exposed infralittoral rock	IR.MIR.KR.XFoR	4,5

<sup>†</sup> The Marine Habitat Classification for Britain & Ireland (v04.05): <u>incc.defra.gov.uk/marinehabitatclassification</u>

<sup>\*</sup> Sites are labelled as follows; 1 = Patch reefs (18/5/2013); 2 = "EA21" reef (19/5/2013); 3 = "EA18" reef (1/6/2013);

<sup>4 =</sup> Lobster Rock (30/6/2013); 5 = Pollack Rock (6/8/2013)

### **Species List**

- \* Sites are labelled as follows; 1 = Patch reefs (18/5/2013); 2 = "EA21" reef (19/5/2013); 3 = "EA18" reef (1/6/2013);
- 4 = Lobster Rock (30/6/2013); 5 = Pollack Rock (6/8/2013)
- ‡ Abundance recorded on the SACFOR scale, plus P for 'present' if no abundance recorded.

No. of unique species recorded (not all to species level) = 166

### 1. Porifera (sponges)

Scientific name	Common name	Site*	Abundance‡	Notes
Amphilectus fucorum	Shredded carrot sponge	1,2,3,4,5	O-R	
Aplysilla sulfurea		1	Р	
Dercitus bucklandi	Black tar sponge	5	0	
Dysidea fragilis	Goosebump sponge	1,2,3,4	F-R	
Endectyon delaubenfelsi		1	R	
Halichondria sp.		3	0	
Halichondria panicea	Breadcrumb sponge	2	R	
Haliclona sp.		1,5	R	
Haliclona fistulosa (?)		3	R	
Haliclona oculata	Mermaid's glove	3	0	
Hemimycale columella	Crater sponge	1,2,4,5	F-O	
Hymeniacidon perleve		1,2,3,5	C-P	
Mycale sp.		1	0	
Mycale cf. macilenta		1	Р	
Pachymatisma johnstonia	Elephant hide sponge	1,2,5	F-R	
Polymastia boletiformis	Yellow hedgehog sponge	5	R	
Polymastia penicillus	Chimney sponge	3	R	
Raspailia ramosa		1,3,5	O-R	
Stelligera rigida		1,2,3,5	O-R	
Suberites carnosus		3	R	
Tethya citrina	Golf ball sponge	2,3	R-P	
Porifera indet. crusts	Encrusting sponges	1,2,3,5	F-O	

### 2. Cnidaria (anemones, hydroids, corals)

Scientific name	Common name	Site*	Abundance‡	Notes
Amphisbetia		2	2	
operculata		2	P	
Anemonia viridis	Snakelocks anemone	1,5	0	
Caryophyllia smithii	Devonshire cup coral	1	R	
Cerianthus lloydii		4	R	
Clytia hemisphaerica		1	Р	
Halecium sp.		3	F	
Isozoanthus sulcatus	Ginger tiny or			
	peppercorn	1	R	
	anemone			
Laomedea sp.		3	F	
Laomedea flexuosa		1,2	C-F	

Nemertesia	Antenna hydroid	1 2 2	O-P	
antennina		1,2,3	U-P	
Plumularia setacea		3	R	
Sarcodictyon sp.		1	0	
Sarcodictyon roseum		2.4	0	
(?)		3,4	U	
Sertularella		1	•	
gaudichaudi		1	C	
Tubularia indivisa	Oaten pipe hydroid	3,5	O-R	

### 3. Annelida (segmented worms)

Scientific name	Common name	Site*	Abundance+	Notes
Bispira volutacornis	Double spiral worm	1,2,3,4,5	F-R	
Eupolymnia nebulosa (?)	Strawberry worm	3,4	O-R	
Lanice conchilega	Sand mason worm	1,4,5	F-O	
Megalomma vesiculosum		5	0	
Pomatoceros sp.	Keel worms	5	F-R	
Sabella pavonina	Peacock, feather duster worm	1,5	O-R	
Sabellaria spinulosa (crust)	Ross worm	1,2,3,5	F-R	
Salmacina dysteri	Coral worm	5	R	
Terebellidae		1,2,3	O-P	

## 4. Crustacea (crabs, lobsters, barnacles)

Scientific name	Common name	Site*	Abundance‡	Notes
Ampelisca sp. (mat)		5	F	
Cancer pagurus	Edible, brown crab	1,2,5	O-P	
Cirripedia	Barnacles	5	R	
Galathea strigosa	Blue striped squat lobster	1	R	
Homarus gammarus	European lobster	1,5	O-R	
Inachus sp.	Sponge spider crab	3	0	
Inachus phalangium	Sponge spider crab	1	R	
Maja squinado	Common spider crab	1,5	0	
Necora puber	Velvet swimming crab	1,2,4,5	O-R	
Paguridae	Hermit crabs	1,5	С	
Pagurus bernhardus	Common hermit crab	3	R	
Palaemon serratus	Common prawn	5	R	
Verruca stroemia	Wart barnacle	1	Р	

## 5. Platyhelminthes (flat worms)

Scientific name	Common name	Site*	Abundance‡	Notes
Prostheceraeus	Candy striped flat	1.2	D	
vittatus	worm	1,5	K	

### 6. Mollusca (snails, bivalves, nudibranchs)

Scientific name	Common name	Site*	Abundance‡	Notes
Archidoris pseudoargus	Sea lemon	3	R	

Scientific name	Common name	Site*	Abundance‡	Notes
Buccinum undatum	Edible whelk, buckie	1,2	O-R	
Calliostoma zizyphinum	Painted topshell	5	R	
Coryphella sp.		2	Р	
Crepidula fornicata	Slipper limpet	1,2,3,5	A-R	Non-native species
Hinia reticulata	Netted dog whelk	1,5	F-R	
Janolus cristatus	Crystal sea slug	3	R	
Ostrea edulis	Native/European oyster	1,2,5	R-P	OSPAR / Biodiversity Action Plan (BAP) / FOCI species
Polynices sp. (eggs)	Necklace shell	4	R	
Trivia arctica	Northern cowrie	3	R	

### 7. Phoronida (horseshoe worms)

Scientific name	Common name	Site*	Abundance‡	Notes
Phoronis sp.	Horseshoe worm	1	R	

## 8. Bryozoa (sea mats)

Scientific name	Common name	Site*	Abundance‡	Notes
Amathia lendigera		1	Р	
Bicellariella ciliata		2,3,5	O-P	
Bugula sp.		4	0	
Bugula plumosa		2,5	F-R	
Crisia sp.	White-clawed sea mosses	4	R	
Chartella papyracea		1,2,3,4,5	C-R	
Disporella hispida		1	Р	
Escharella immersa		1	Р	
Escharella variolosa		1	Р	
Flustra foliacea	Hornwrack	1,3,4,5	C-R	Indicator species
Nolella dilatata		1	Р	
Parasmittina trispinosa		3	R	
Pentapora foliacea	Ross coral, potato crisp bryozoan	4	R	
Plagioecia sarniensis		1	Р	
Schizomavella linearis		1	Р	
Bryozoa indet. crusts	Encrusting bryozoans	1,5	F-R	

## 9. Echinodermata (starfish, sea cucumbers)

Scientific name	Common name	Site*	Abundance‡	Notes
Ophiothrix fragilis	Common brittlestar	1	R	

# 10. Tunicata (sea squirts)

Scientific name	Common name	Site*	Abundance‡	Notes
Ascidia mentula	Red sea squirt	1,2,3,4,5	O-P	
Ascidiella aspersa	Fluted sea squirt	3	R	
Ascidiella scabra		1	R	
Botrylloides leachi		5	R	
Botryllus schlosseri	Star sea squirt	3,5	O-R	
Ciona intestinalis	Yellow-rimmed sea	5	R	
	squirt			

Clavelina lepadiformis	Lightbulb sea squirt	5	0	
Dendrodoa grossularia	Gooseberry sea squirt	1	F	
Morchellium argus	Four-spotted sea squirt	5	R	
Polycarpa pomaria		1,2	R	
Polycarpa scuba	Teapot sea squirt	2,3 (?)	F-P	
Pyura tessellata		1	Р	
Styela clava	Leathery sea squirt	2,3,5	R	Non-native species

## 11. Pisces (fish)

Scientific name	Common name	Site*	Abundance+	Notes
Callionymus sp.	Dragonet	5	0	
Centrolabrus	Rock cook	5	R	
exoletus		J	K	
Conger conger	Conger eel	1	R	
Ctenolabrus rupestris	Goldsinny	1,2,3,4,5	F-O	
Dicentrarchus labrax	Bass	1,2,4	R	
Gobius couchi	Couch's goby	3	R	
Gobius niger	Black goby	1,2,3,5	F-P	
Gobius paganellus	Rock goby	5	R	
Gobiusculus	Two-spot goby	F	0	
flavescens		5	0	
Labrus bergylta	Ballan wrasse	2,5	F-R	
Labrus mixtus	Cuckoo wrasse	1,4,5	O-R	
Microstomus kitt	Lemon sole	4	R	
Parablennius	Tompot blenny	1 4 5	0.0	
gattorugine		1,4,5	O-R	
Pholis gunnellus	Butterfish	3	R	
Pollachius pollachius	Pollack	4,5	R	
Pomatoschistus spp.	Sand gobies	3,5	C-O	
Pomatoschistus	Painted goby	1	F	
pictus		1	F	
Raja clavata	Thornback ray	3	R	
Scyliorhinus canicula	(Common, lesser spotted) dogfish, sandy dog, small spotted cat shark, rough hound	1	R	
Scyliorhinus stellaris (eggcase)	Nursehound, bull huss	3	Р	
Spondyliosoma cantharus (nests)	Black bream	3,5	F-O	
Symphodus bailloni (nest)	Baillon's wrasse	2,3,5	O-P	Lusitanian species, uncommon in English Channel
Taurulus bubalis	Short spined scorpion fish	5	0	
Thorogobius ephippiatus	Leopard spotted goby	1,5	R	
Trisopterus luscus	Bib, pout, pouting	1,2,4	F-R	
Trisopterus minutus	Poor cod	5	0	

## 12. Algae (seaweeds)

Scientific name	Common name	Site*	Abundance‡	Notes
Rhodophyceae	Foliose red algae	1	R	
Aglaothamnion		4 F	F	
byssoides (?)		4,5	r	
Asparagopsis armata	Harpoon weed	г	С	Non notive energies
(Falkenbergia stage)		5		Non-native species
Bonnemaisonia sp.		5	F	
Brongniartella	Brongniarts's Thread	4.5	^ F	
byssoides	Weed	4,5	A-F	
Calliblepharis ciliata	Beautiful eyelash, red fringed weed	3,4,5	A-R	
Chondria dasyphylla	Diamond Cartilage Weed	5	0	
Chylocladia	Juicy Whorl Weed			
verticillata	00.07	5	R	
Corallinaceae	Coralline algae			
(crusts)	Goramino angue	1,3,4,5	F-R	
Drachiella	Iridescent Drachiella,			
heterocarpa	rainbow weed	5	0	
Dudresnaya	Dudresnay's			
verticillata	Whorled weed	5	R	
Gracilaria sp.		5	0	
Griffithsia	Mrs Griffith's coral			
corallinoides	weed	5	R	
Halarachnion	Sea spider weed			
ligulatum	Joan Springer Wood	5	F	
Halurus flosculosus	Mrs Griffiths' Little Flower	4,5	0	
Heterosiphonia	Siphoned feather	_	_	
plumosa	weed	5	R	
Hypoglossum	Under tongue weed	_	_	
hypoglossoides		5	0	
Monosporus		_	_	
pedicellatus		5	0	
Phyllophora crispa	Sandy leaf bearer	5	0	
Plocamium	Cock's comb, red			
cartilagineum	comb weed	5	A	
Radicilingua	Creeping tongue		_	
thysanorhizans	weed	5	R	
Rhodymenia	Spiky rose weed	5	0	
ardissonei	Holmosis rosss d		0	
Rhodymenia holmesii	Holmes's rose weed Shaded weed	5 5		
Schottera nicaeensis		5	0	
Sphondylothamnion	Whorled bush weed	5	R	
multifidum	Hairy backet wood	5	R	
Spyridia filamentosa	Hairy basket weed	5	, K	
Dictyota dichotoma	Divided net weed, brown fan weed	5	0	
Ectocarpaceae	DIOWITIAIT WCCC	3	R	
Halidrys siliquosa	Sea oak (brown), pod			
, , , ,	weed	5	R	

Scientific name	Common name	Site*	Abundance‡	Notes
Laminaria sp.	Kelp	4	0	
Saccorhiza polyschides	Furbelows	4	R	
Sporochnus pedunculatus	Woolly seed weed	5	F	
Taonia atomaria	Dotted feather weed	5	F	
Bryopsis sp.	Mossy feather weeds	4	0	
Bryopsis plumosa	Mossy feather weed	5	R	
Cladophora sp.	Green branched weeds	5	R	
Derbesia marina	Silky Thread Weed	3	0	
Ulva lactuca	Sea lettuce	5	0	

Dorset Wildlife Trust (DWT), Brooklands Farm, Forston, Dorchester, Dorset, DT2 7AA; Tel: 01305 264620; Fax: 01305 251120. Registered Charity No. 200222. For more information about DWT, our work and the Seasearch project, please visit www.dorsetwildlifetrust.org.uk or email seasearch@dorsetwildlifetrust.org.uk

Seasearch is a partnership between the Marine Conservation Society (MCS), The Wildlife Trusts, statutory nature conservation bodies and others, co-ordinated nationally by MCS and co-ordinated and delivered locally in England by Wildlife Trust and MCS local co-ordinators. For more information on Seasearch and to see all of the partners involved nationally, please visit <a href="https://www.seasearch.org.uk">www.seasearch.org.uk</a> or email info@seasearch.org.uk

DWT would like to acknowledge the support and funding received for Dorset Seasearch from the Marine Conservation Society and from the Interreg IVa / ERDF fund under the auspices of the PANACHE project.





