

Seasearch Survey of Guernsey



June 2018

A report to La Société Guernesiaise and the States of Guernsey

by

Charlotte Bolton National Seasearch Co-ordinator





Seasearch

Seasearch is a volunteer underwater survey project for recreational divers and snorkelers to record observations of marine habitats and the life they support. The information gathered is used to increase our knowledge of the marine environment and contribute towards its conservation. Seasearch is a partnership between the Marine Conservation Society (MCS), The Wildlife Trusts, statutory nature conservation bodies and others, co-ordinated nationally by MCS and co-ordinated and delivered locally in England by Wildlife Trust and MCS local co-ordinators.

Financial support for the programme comes mainly from the Marine Conservation Society and the programme is also receiving (or has received in the recent past) financial support from Natural England, Scottish Natural Heritage, Natural Resources Wales and The Crown Estate.

Volunteers can participate in training courses and this report describes one of many surveys organized during the diving season. For more information visit www.seasearch.org.uk

The objectives of the Seasearch programme are:

- To gather information on seabed habitats and associated marine wildlife in Britain and Ireland through the participation of volunteer recreational divers and snorkellers
- To encourage the participation of volunteer recreational divers and snorkelers in marine conservation through gathering data, particularly for areas where little data exists or where there is a conservation need
- To provide training in recording skills to enable volunteers to participate and contribute data to Seasearch
- To make quality assured Seasearch data available to partner organisations and the general public
- To raise public awareness of the diversity of marine life and habitats in Britain and Ireland through the dissemination of information gathered and the identification of issues arising from it.

Marine Conservation Society

The Marine Conservation Society (MCS) is the UK Charity dedicated to the protection of the marine environment and its wildlife. Since its formation in 1983, MCS has become a recognized authority on marine and coastal conservation and produces the annual *Good Beach Guide*, as well as promoting public participation in volunteer projects and surveys such as *Adopt-a-Beach*, *Seasearch* and *Basking Shark Watch*.

Marine Conservation Society, Overross House, Ross Park, Ross-on-Wye, HR9 7US. Tel: 01989 566017, Website www.mcsuk.org



Background	l inform	nation	2
Synopsis			4
1	Introdu	uction	4
2	Site De	escriptions	6
	2.1	Cat Rock, Les Hanois	6
	2.2	Les Sept Boues	9
	2.3	Fourquie de la Moye (Icart Bay)	11
	2.4	Saints Bay Harbour	13
	2.5	North of Pea Stacks (Jerbourg Point)	16
	2.6	Pea Stacks (Jerbourg Point)	18
3	Discuss	sion	21
	3.1	Priority species	21
	3.2	Non-native species	24
	3.3	Range of habitats and biotopes	24
	3.4	Diversity of species	24
Appendix 1	Species	s List	26
Appendix 2	JNCC s	ublittoral biotopes identified	38
Acknowled	gement	S	39

Cover photo: A break in the fog at Les Hanois lighthouse, South-west Guernsey

Background (page 2): A breeding pair of black-faced blennies (*Tripterygion delaisi*) by Richard Yorke **Below:** Green ormer (*Haliotis tuberculata*) by Richard Yorke



Synopsis

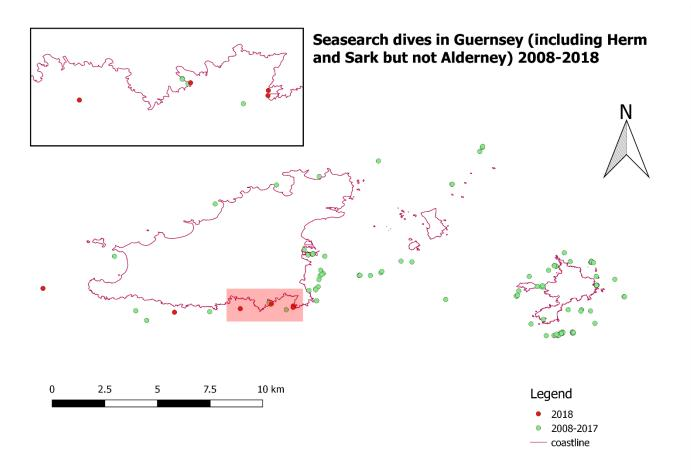
This report presents the results of a survey of sublittoral marine habitats and species carried out in Guernsey at the beginning of June 2018. The surveys used the Seasearch methodology and were carried out by four volunteer divers from Dorset and Staffordshire (all experienced Surveyors, including the National and Dorset Co-ordinators).

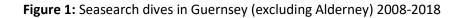
A relatively benign weather forecast for the week with high pressure and north-easterly winds allowed us to carry out surveys along the relatively unvisited (by Seasearch) south coast of the island, though strong winds and fog did cause a certain amount of anxiety and changes of plan at times. We were extremely fortunate to have a window of approximately one hour which enabled us to dive Cat Rock at Les Hanois before the fog returned and the swell increased.

At each site records were made of the habitats and species present, using the standard Seasearch survey form, which enabled the assignment of biotopes; these data are described on a site by site basis in the report.

1. Introduction

Seasearch surveys have been carried out around the main island of Guernsey since 2008, by local and visiting divers. The large tidal range and strong tidal streams make diving around the island challenging and local knowledge of the sites and conditions is invaluable. The conditions are particularly tricky on the west coast, as evidenced by the very small number of Seasearch dives carried out in this area. Shore diving necessarily explores the intertidal habitat unless very long swims are undertaken, and there are few commercial dive charter boats available. As a result, Guernsey is somewhat deficient in terms of marine data, especially that in the public domain (all Seasearch data is freely available to download from the National Biodiversity Network under a CC-BY, Creative Commons attribution licence¹).





Seasearch Survey of Guernsey, June 2018

The diving on this trip was carried out from the Blue Dolphins Sub Aqua Club RIB and on Andy Linehan's Rodman 800 motor-cruiser 'Beryl Ann', plus one shore dive. We are deeply indebted to Ian Jowitt, Terry Ozanne and Andy Linehan for their enthusiasm, invaluable local knowledge and willingness to help us with the surveys. The diving took place over a 4-day period between 6th and 9th June, chosen for the neap tides.

Eleven survey forms were completed from the 6 sites shown in red in the map above (Figure 1). The two buddy pairs went in opposite directions (where topographically and tidally possible) to maximise the coverage of the survey, and each pair completed a separate survey form; essentially the same area was surveyed by both buddy pairs on the final dive so a group form was completed. Photographs were taken at all sites.

Date	Site Name	Type of dive	Event reference(s)
06/06/2018	Saint's Bay Harbour	Shore dive	NT18/043, NT18/044
07/06/2018	Les Sept Boues	RIB dive	NT18/028, NT18/040
07/06/2018	North of Pea Stacks	RIB dive	NT18/029, NT18/041
08/06/2018	Cat Rock, Les Hanois	Hardboat dive	NT18/030, NT18/046
08/06/2018	Fourquie de la Moye, Icart Bay	Hardboat dive	NT18/031, NT18/045
09/06/2018	Pea Stacks	Hardboat dive	NT18/042 (group form)

The data on the recording forms have been entered into the Marine Recorder database by the former National Coordinator, Chris Wood, and subsequently have been made available to the Guernsey Biological Records Centre, La Société Guernesiaise and the States of Guernsey Biodiversity Section in the form of a Marine Recorder snapshot.



Figure 3: The dive team on the Blue Dolphins RIB, anchored north of Jerbourg Point



Figure 4: The hardboat dive platform at Les Hanois (Andy Linehan's Rodman 800 motor cruiser 'Beryl Ann')



Figure 5: Earlier the same morning in St Peter Port – conditions didn't look promising!

2. Site Descriptions

The 2018 sites are described below in order from west to east.

2.1 Cat Rock, Les Hanois (49° 25.835'N 002° 42.281'W)

Surveyed 08/06/2018 by Charlotte Bolton and Rik Girdler (buddy pair), Lin Baldock and Richard Yorke (buddy pair). Position shown is the start of the dive. Two Survey forms completed.

Site Summary (Habitat/Community Types)

A high-energy site, boulder and bedrock reef with meandering gullies, sloping down to the south-east to a seabed of coarse mobile sand. Upper surfaces dominated by foliose red algae with sponge cushions (at 21-23m bsl). Vertical faces with branching sponges, *Alcyonidium diaphanum* and tunicate turf (at 22-25m bsl).

Observations/Features of Interest

Large crawfish (*Palinurus elephas*); the starfish *Stichastrella rosea* (an unusual record for this far south – first Seasearch record for the Channel Islands).

Human Activities/Impacts

Potting in vicinity

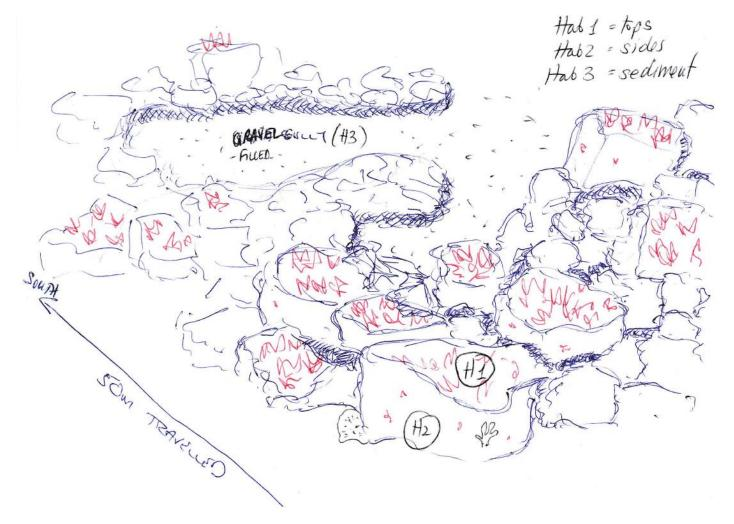


Figure 5: Sketch of the survey site at Cat Rock, Les Hanois (RG)




Figure 6: Dense turf of sponges and tunicates with mixed red algae on the reef



Figure 7: Lots of mobile coarse sediment creates a tough scoured environment around the base of the boulders and reef



Figure 8: Wide-angle shots of the reef habitat at Cat Rock, Les Hanois, showing dense algal and sponge cover

2.2 Les Sept Boues (49° 24.90'N 002° 37.13'W)

Surveyed 07/06/2018 by Charlotte Bolton/Rik Girdler and Lin Baldock/Richard Yorke. Two Survey forms completed.

Site Summary (Habitat/Community Types)

A tide-swept (especially at the time of the survey!) area of bedrock reef with gullies and deep canyons. Kelp forest on the upper surfaces and silty, short animal turf of sponges, hydroids and cup corals on the vertical walls. Coarse mobile sediment at the base of the walls at 22m bsl.

Observations/Features of Interest

Scarlet and gold cup corals (Balanophyllia regia), Rare seafans (Eunicella verrucosa).

Seasearch Survey of Guernsey, June 2018

Human Activities/Impacts

Potting in the vicinity. No litter or other human impacts observed.

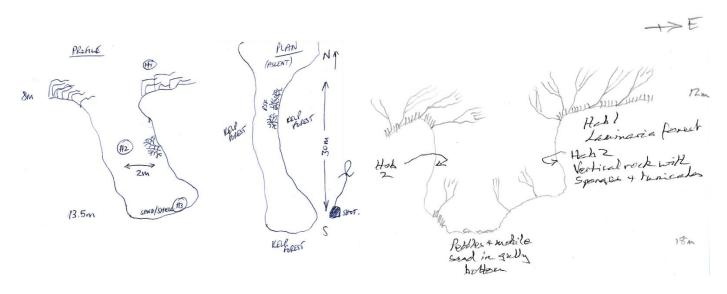


Figure 9: Plan and profiles of Les Sept Boues (CB (left), LB (right))



© Rik Girdler




Figure 10: Silted animal turf on gully walls at Les Sept Boues, and the mobile coarse sediment at the gully base.

2.3 Fourquie de la Moye, Icart Bay (49° 25.04'N 002° 34.55'W)

Surveyed 08/06/2017 by Charlotte Bolton/Rik Girdler and Lin Baldock/Richard Yorke. Two Survey forms completed.

Site Summary (Habitat/Community Types)

Very silty large boulders and bedrock cliff with barnacles and red algal turf on upward-facing surfaces below dense kelp forest. Silty verticals with branching sponges and tunicate turf. Wide gullies running approx. N-S with very soft silty sediment at the bottom and collecting on ledges on the sides.

Observations/Features of Interest

Very overgrown silty seafans. Nationally rare sponge Adreus fascicularis. Small-eyed ray (Raja microocellata).

Human Activities/Impacts

Potting in vicinity; abandoned lobster pot and rope seen.

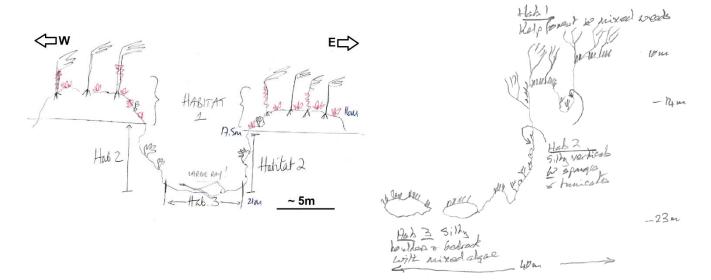


Figure 11: Profiles of Fourquie de la Moye (CB (left), LB (right))



Figure 12: Wide-angle views of the heavily-silted reef at Fourquie de la Moye



Figure 13: An unusual black sponge and a small-eyed ray (Raja microcellata) at Fourquie de la Moye




Figure 14: Typical southern species on the very silty reef at Fourquie de la Moye

2.4 Saints Bay / Saints Bay Harbour (49° 26.385'N 002° 31.355'W)

Surveyed 06/06/2018 by Charlotte Bolton/Rik Girdler (east from harbour wall) and Lin Baldock/Richard Yorke (south/south-west). Two Survey forms completed.

Site Summary (Habitat/Community Types)

East-facing sea wall with boat moorings. Boulder field with dense tall algae (*Sargassum muticum*) and understorey of mixed algae dropping to fairly level seabed of coarse sand and small shell pieces (some gravel in patches) with mobile life and much evidence of infauna. To the south, bedrock reef with kelp forest on top; overhangs with scarlet and gold cup corals (*Balanophyllia regia*).

Observations/Features of Interest

Non-native algae: *Sargassum muticum, Asparagopsis armata* and *Dasysiphonia japonica*. Many ctenophores and plankton in the water column.

Human Activities/Impacts

Boats – mooring lines on wall and mooring buoys on the seabed to the east. To the south - Crab pot full of spider crabs and 2 large ballan wrasse.

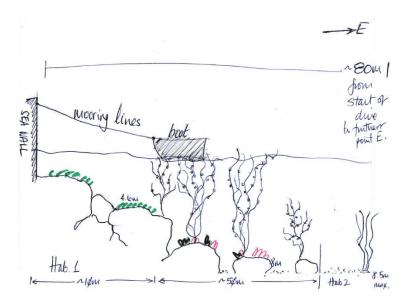


Figure 15: Profile of Saints Bay Harbour (CB)





Figure 16: A dense understorey of mixed algae beneath the kelp and *Sargassum*, including the non-native red harpoon weed *Asparagopsis armata* (photo right).

The sandy seabed to the east of the harbour wall was dense with infauna including bivalves, polychaete worms and tiny anemones (below).







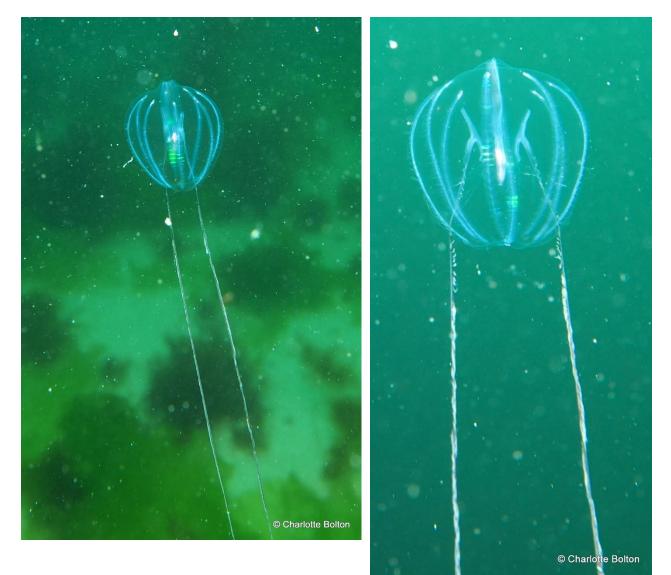


Figure 17: There were notably large numbers of ctenophores in the water column at safety stops on most of the dives, particularly these sea gooseberries (*Pleurobrachus pileus*).



Figure 18: Marine life on the reef to the south of Saints Bay Harbour

2.5 Pea Stacks, Jerbourg Point (49° 25.04'N 002° 32.48'W)

Surveyed 07/06/2018 by Charlotte Bolton/Rik Girdler and Lin Baldock/Richard Yorke. One group Survey form completed since both buddy pairs surveyed effectively the same area.

Site Summary (Habitat/Community Types)

Bedrock reef with kelp forest dropping to very silty boulder field with foliose mixed algae to coarse shell/stone sand waves with abundant polychaete tubes (20m bsl).

Observations/Features of Interest

One small crawfish (*Palinurus elephas*) recorded on the reef. Nationally rare sponge *Adreus fascicularis*. Several dead but attached seafan (*Eunicella verrucosa*) skeletons.

Human Activities/Impacts

Potting in the vicinity. Litter - one plastic bag

- 20m 6 The 1200 Zon

Figure 19: Plan and profile at Pea Stacks, Jerbourg Point (LB)






Figure 20: Marine life at Pea Stacks, Jerbourg Point

2.6 North of Pea Stacks, Jerbourg Point (49° 25.145'N 002° 32.476'W)

Surveyed 07/06/2018 by Charlotte Bolton/Rik Girdler (north from boat position given above) and Lin Baldock/Richard Yorke (south-east). Two Survey forms completed.

Site Summary (Habitat/Community Types)

To the north: Silty boulders of seabed of pebbles, rising gently to the north. Enormous boulder with large cave beneath. Occasional kelp, dense red weeds.

To the south-east: Gently-sloping seabed of pebbles and fine sand dominated by mixed red seaweeds with steep bedrock and boulders to the south. Latter with kelp forest and overhangs with short animal turf.

Observations/Features of Interest

Green ormer (Haliotis tuberculata) were recorded 'in the open' by both buddy pairs at this site.

To the north: tiny crawfish (*Palinurus elephas*) in fissure between boulders.

To the south-east: juvenile crawfish (overall length ~8cm). Non-native seaweed *Dasysiphonia japonica* co-dominant on sediment.

Human Activities/Impacts

To the north: nothing seen.

To the south-east: Potting in vicinity; one crab pot seen on dive.




Figure 21: Plan and profile of the dives at North of Pea Stacks (CB (left), LB (right))



Figure 22: Wide-angle views of the reef (left) and seabed (right) North of Pea Stacks



Figure 23: Marine life at North of Pea Stacks, Jerbourg Point



Figure 24: Dramatic geology looking south-east from the anchored RIB just north of Jerbourg Point

3 Discussion

3.1 Priority species (seafans, *Eunicella verrucosa*; crawfish/crayfish/spiny lobster *Palinurus elephas*; green ormer (*Haliotis tuberculata*)

Seafans, *Eunicella verrucosa*, were recorded at four sites (Pea Stacks, North of Pea Stacks, Fourquie de la Moye and Les Sept Boues). None were in very good condition, being fouled or in one instance, completely lacking in coenenchyme tissue (but with the underlying skeleton still attached to the reef). This reinforces observations from 2017 and bears further investigation – a possible explanation is the *Vibrio* bacterial infection that affected seafans on the island of Lundy in the Bristol Channel in the early 2000s².


Juvenile (unbranched) seafans were recorded and even small and sickly colonies hosted the seafan nudibranch (*Tritonia nilsodhneri*). The seafan anemone (*Amphianthus dohrnii*) was not recorded at any of the sites.





Large seafan in the gully at Les Sept Boues (above)

Many seafan nudibranchs (*Tritonia nilsodhneri*) on this colony at Les Sept Boues (right)







A heavily-fouled seafan at the silty Fourquie de la Moye site (ABOVE)

An unbranched ?4yo seafan at Les Sept Boues (LEFT)

A total of four crawfish (*Palinurus elephas*) were recorded at three sites dived on this trip, distributed as follows:

Site	Number of <i>P. elephas</i> seen
North of Pea Stacks (north from entry point)	1 (tiny/juvenile)
North of Pea Stacks (south-east from entry point)	1 (juvenile)
Pea Stacks	1 (small/juvenile)
Cat Rock, Les Hanois	1 (large)





(LEFT) Small *Palinurus elephas* at Pea Stacks. (ABOVE) Large *Palinurus elephas* at Cat Rock.



Ormer, *Haliotis tuberculata*, were recorded at one site (North of Pea Stacks) albeit by both buddy pairs who travelled in different directions from the entry point of the dive. Both sightings were of an animal out in the open rather than hiding away in a crevice – this was regarded as unusual but may reflect the relative inexperience of the surveyors with regard to this species.

Seasearch Survey of Guernsey, June 2018

3.2 Non-native species

Only *Sargassum muticum* and *Styela clava* are listed as 'alien invasive species' for Guernsey on the Global Invasive Species Database (GISD)³. Wireweed, *Sargassum muticum*, was recorded at Abundant abundance on the Saints Bay Harbour shore dive and at no other site; there were no records of *Styela clava* in 2018.

Other non-native species recorded included the red algae Asparagopsis armata (harpoon weed) and Dasysiphonia japonica.

3.3 Range of habitats and biotopes

JNCC biotopes have been identified for all sites. The list of biotopes identified is shown in Appendix 2.

Twelve different biotopes were identified, the majority of which (6) are for Infralittoral Rock (2 Circalittoral Rock, 4 Sublittoral Sediment). This is unsurprising given that the sites surveyed were generally inshore because of the conditions. Many of the biotopes assigned were not an ideal match (conditions siltier than the habitat classification description) which exposes the inadequacies of the scheme rather than any adverse comment on the very experienced post-survey assessor.

3.4 Diversity of species

Appendix 1 contains a list of all of the species recorded and the sites at which each species was present. It also shows the range of abundance for each site. This is because separate habitats are recorded and species may occur in more than one. Abundances use the SACFOR scale (superabundant-abundant-common-frequent-occasional-rare). In cases where species were subsequently identified from photographs, or where the recorder was uncertain, P for present is substituted for the abundance scale.

Phylum/group	Total number of taxa records	Number of unique taxa recorded
Sponges (Porifera)	133	33
Hydroids, anemones and corals (Cnidaria and Ctenophores)	51	22
Worms (Annelida)	22	9
Crustaceans	31	11
Molluscs	47	21
Bryozoans	60	15
Echinoderms	30	13
Sea squirts (Ascidians)	87	25
Fish (bony and cartilaginous)	36	14
Algae	222	62
TOTAL	719	225

The high number of algal records reflects the experience and expertise of one of the surveyors on the trip. Taxa counts could undoubtedly have been higher given facilities for sampling and examination of specimens – none were taken on this trip.

Some typically southern/south-western species were recorded, namely the green ormer (*Haliotis tuberculata*), the crumpled duster sponge (*Axinella damicornis*), the yellow cluster anemone (*Parazoanthus axinellae*), tassel weed (*Carpomitra costata*), the scarlet and gold cup coral (*Balanophyllia regia*) and a colonial ascidian that lacks a common name (*Polysyncraton lacazei*). The *Aplidium* 'strawberry' ascidian (also lacking a common name) recorded at 3 of the sites (Cat Rock, Pea Stacks and Fourquie de la Moye) and 'sandy polyclinid' (unidentified to species; recorded at Cat Rock and Fourquie de la Moye) seem to have a similar southern/south-western distribution having been recorded in the Channel Islands but also on the mainland south coast (Cornwall/Devon/Dorset). Further work will be required to identify these ascidians to species. The echinoderm *Stichastrella rosea* has a generally northern distribution; the sighting at Cat Rock represents the first Seasearch record for the Channel Islands. The tiny burrowing anemone

Halcampa chrysanthellum was spotted in the sand amongst the moorings at Saints Bay Harbour – the second record for the Channel Islands, but this is more likely under-recorded than genuinely rare.

Appendix 1: Species List

		Les Sept	North of Pea Stacks,	Pea Stacks,	Saint's Bay &	Cat Rock,	Fourquie de la
		Boues	Jerbourg Point	Jerbourg Point	Harbour	Les Hanois	Moye, Icart Bay
PORIFERA							
Adreus fascicularis		R	R	R		R	R
Amphilectus fucorum							R
Aplysilla sulfurea							Р
Axinella damicornis		0	0	RO	R	ROR	00
Axinella dissimilis		R	R	0		0	00
Axinella infundibuliformis							Р
Ciocalypta penicillus						R	
Clathrina coriacea (uncertain)						R	
Cliona celata		R	R		R	R	RO
Cliona celata	MASSIVE	R	R	R		R	R
Dercitus (Dercitus) bucklandi		R	R				
Dysidea fragilis		RR	RR				00
Grantia compressa						R	
Haliclona		0	0				
Haliclona (uncertain)			Р				
Haliclona (Reniera) cinerea		R	R				
Haliclona (Reniera) cinerea (uncertain)						R	R
Haliclona (Rhizoniera) viscosa						FR	
Haliclona fistulosa (uncertain)		R	R				
Hemimycale columella		RR	RR	RR		RR	00
Homaxinella subdola				R		R	R

	Les Sept	North of Pea Stacks,	Pea Stacks,	Saint's Bay &	Cat Rock,	Fourquie de la
	Boues	Jerbourg Point	Jerbourg Point	Harbour	Les Hanois	Moye, Icart Bay
Homaxinella subdola (uncertain)	R	R				
Hymedesmia (Hymedesmia)					0	
paupertas						
Hymedesmia (uncertain)						R
Leucosolenia	0	0				R
Myxilla (Myxilla) incrustans					RR	
Pachymatisma johnstonia	0	0	R	R	RR	ROO
Phorbas plumosus	R	R		0	0	
Polymastia boletiformis	0	0	R		R	00
Polymastia penicillus	R	R				RR
Porifera indet crusts	FF	FF	OF	OR	OFOR	FRR
Raspailia (Raspailia) ramosa	0	0				0
Raspailiidae	F	F	0		0	R
Sycon ciliatum	RR	RR	OR		OR	
Terpios gelatinosus						R
Tethya citrina			R		R	R
Ulosa stuposa					00	
CNIDARIA/						
CTENOPHORA						
Actinothoe sphyrodeta					R	
Alcyonium digitatum						R
Alcyonium glomeratum	0	0				0
Anemonia viridis				R	R	
Balanophyllia (Balanophyllia) regia	FR	FR	R	R	RR	F

		Les Sept	North of Pea Stacks,	Pea Stacks,	Saint's Bay &	Cat Rock,	Fourquie de la
		Boues	Jerbourg Point	Jerbourg Point	Harbour	Les Hanois	Moye, Icart Bay
Capnea sanguinea							R
Caryophyllia (Caryophyllia) inornata		0	0				R
Caryophyllia (Caryophyllia) smithii		FR	FR	R	R	RR	R
Cerianthus lloydii				R		R	
Corymorpha nutans				R		R	
Corynactis viridis		R	R				R
Epizoanthus couchii						RP	
Eunicella verrucosa		0	0				
Eunicella verrucosa	DEAD		Р	R		R	
Eunicella verrucosa	FOULED						R
Eunicella verrucosa	SICKLY			R		R	
Gymnangium montagui						FR	
Halcampa chrysanthellum					R	R	
Halecium halecinum (uncertain)		Р	Р				
Hydrozoa	SHORT TURF					0	
Isozoanthus sulcatus				R		R	RR
Nemertesia antennina						R	
Pachycerianthus	DOROTHY						R
Parazoanthus axinellae		F	F				0
Pleurobrachia pileus					0	0	
ANNELIDA							
Arenicola	CASTS				F	F	

		Les Sept	North of Pea Stacks,	Pea Stacks,	Saint's Bay &	Cat Rock,	Fourquie de la
		Boues	Jerbourg Point	Jerbourg Point	Harbour	Les Hanois	Moye, Icart Bay
Bispira volutacornis		RR	RR	0		0	
Chaetopterus				R		R	
Chaetopterus	TUBES						Р
Filograna						Р	
Filograna	OR SALMACINA	L				R	
Lanice conchilega				R	0	RO	
Polychaeta	TUBES			А	FO	AFO	
Salmacina	OR FILOGRANA						0
Salmacina dysteri	SALMACINA/FILOGRANA	F	F				
Spirorbis	ON ORMER		R				
Terebellidae					0	0	
CRUSTACEA							
Anilocra				R			
Anilocra	ON GOLDSINNY		R				
Anilocra	ON WRASSE		R			R	
Cancer pagurus		R	R	R		R	
Cirripedia						RP	AC
Galathea strigosa		R	R				
Maja brachydactyla		R	R	OR	FR	ORFR	F
Megatrema anglicum				R		R	Р
Mysida					F	F	
Necora puber		R	R				
Paguridae					RO	RO	
Pagurus cuanensis					R	R	1

		Les Sept	North of Pea Stacks,	Pea Stacks,	Saint's Bay &	Cat Rock,	Fourquie de la
	1	Boues	Jerbourg Point	Jerbourg Point	Harbour	Les Hanois	Moye, Icart Bay
Palinurus elephas				R		R	
Palinurus elephas	JUVENILE		R				
Palinurus elephas	LARGE					R	
MOLLUSCA							
Aplysia punctata				R		R	
Aplysia punctata	EGGS						
Bivalvia	SIPHONS				FO	FO	
Calliostoma zizyphinum		R	R		R	R	RR
Colpodaspis						R	
Colpodaspis (uncertain)							R
Diaphorodoris alba				R		R	R
Diaphorodoris luteocincta				R		R	
Doris sticta							R
Euspira nitida	EGGS			R		R	
Gibbula cineraria					R	R	R
Haliotis tuberculata				R		R	
Limacia clavigera				R		R	
Loligo	EGGS			R		R	
Nassarius reticulatus					F	F	
Okenia	EGGS	Р	Р				
Polycera					R	R	
Polycera faeroensis		R	R				RRR
Polycera quadrilineata							RR
Solenidae	DEAD/SHELLS		Р		R	R	

		Les Sept	North of Pea Stacks,	Pea Stacks,	Saint's Bay &	Cat Rock,	Fourquie de la
	T	Boues	Jerbourg Point	Jerbourg Point	Harbour	Les Hanois	Moye, Icart Bay
Thecacera pennigera				RR		RR	
Tritia					0	0	
Tritonia nilsodhneri		0	0	R		R	
BRYOZOA							
Aetea anguina						F	
Alcyonidium diaphanum		R	R				0
Bryozoa indet crusts				F		F	RPR
Bryozoa indet crusts	ORANGE ON ORMER		R				
Bryozoa indet crusts	ORANGE	0	0				
Bugula plumosa		0	0	F		F	OF
Bugulina flabellata		R	R	R		R	RO
Caberea boryi (uncertain)		F	F				
Candidae		0	0				0
Cellepora pumicosa							0
Crisia		FRR	FRR				FFR
Crisia	SILTY TURF		A				
Crisiidae							0
Disporella hispida (uncertain)	ON ORMER		R				
Electra pilosa		0	0	00	С	000	FO
Flustra foliacea						R	
Membranipora membranacea				0	RFF	ORFF	R
Pentapora foliacea						0	OR
ECHINODERMATA							
Amphipholis squamata		Р	Р				

		Les Sept	North of Pea Stacks,	Pea Stacks,	Saint's Bay &	Cat Rock,	Fourquie de la
		Boues	Jerbourg Point	Jerbourg Point	Harbour	Les Hanois	Moye, Icart Bay
Aslia lefevrii				R		R	0
Asterina gibbosa						Р	
Echinus esculentus							R
Henricia		OR	OR				ROO
Henricia oculata						R	
Holothuroidea	ASLIA/PAWSONIA						R
Marthasterias glacialis		0	0	R		R	FF
Ophiuroidea	TINY	Р	Р				
Pawsonia saxicola				R		R	
Stichastrella rosea						R	
Stichastrella rosea (uncertain)						R	
Thyone fusus							R
Thyone roscovita				R		R	
TUNICATA							
Aplidium	STRAWBERRY			0		0	0
Aplidium elegans							RR
Aplidium ocellatum							RR
Aplidium punctum		OOF	OOF	0		0	000
Aplidium turbinatum						R	
Ascidia mentula		R	R	0	R	OR	R
Ascidia virginea							R
Botryllus schlosseri				R		R	
Clavelina lepadiformis		R	R				
Didemnidae			0				

		Les Sept	North of Pea Stacks,	Pea Stacks,	Saint's Bay &	Cat Rock,	Fourquie de la
Didemnum coriaceum		Boues R	Jerbourg Point R	Jerbourg Point	Harbour	Les Hanois	Moye, Icart Bay RR
Didemnum maculosum		R	R				R
Didemnum maculosum	ON KELP STIPE		0				
Didemnum maculosum	V. DENTATA	0	0				R
Diplosoma spongiforme				0		0	R
Lissoclinum perforatum		R	R				RR
Morchellium argus		R	R				
Perophora		F	F				
Perophora listeri						F	
Polycarpa	ERRANS						R
Polyclinidae	SANDY					0	
Polyclinum	SANDY						Р
Polysyncraton lacazei		0	0	0	0	00	ROO
Pycnoclavella aurilucens		С	С				РР
Pycnoclavella producta							F
Pycnoclavella stolonialis						FF	
Stolonica socialis		0	0	R		R	OFO
PISCES							
Ammodytidae					R	R	
Callionymus					R	R	
Callionymus	JUVENILE			R	R	RR	
Centrolabrus exoletus				0		0	
Ctenolabrus rupestris				0		0	0
Gobiusculus flavescens					0	0	

		Les Sept	North of Pea Stacks,	Pea Stacks,	Saint's Bay &	Cat Rock,	Fourquie de la
	1	Boues	Jerbourg Point	Jerbourg Point	Harbour	Les Hanois	Moye, Icart Bay
Labrus bergylta		RR	RR	R	R	RR	
Labrus mixtus				0		0	F
Parablennius gattorugine							R
Pollachius pollachius		0	0				
Pomatoschistus					RR	RR	
Pomatoschistus pictus							
Raja microocellata							R
Thorogobius ephippiatus				R		R	
Tripterygion delaisi					R	R	
ALGAE							
Acrosorium ciliolatum		RF	RF	0		0	R
Ahnfeltia plicata					R	R	
Asparagopsis armata					OF	OF	
Bonnemaisonia asparagoides					R	R	
Bonnemaisonia hamifera					R	R	
Calliblepharis ciliata				F		F	FFF
Callophyllis laciniata		R	R		0	0	
Carpomitra costata			R				OR
Ceramium					0	0	
Chondria dasyphylla					RR	RR	
Chondrus crispus					С	C	
Chorda filum					С	C	
Chylocladia verticillata			R				
Corallinaceae	CRUSTS				1		RRR

		Les Sept	North of Pea Stacks,	Pea Stacks,	Saint's Bay &	Cat Rock,	Fourquie de la
		Boues	Jerbourg Point	Jerbourg Point	Harbour	Les Hanois	Moye, Icart Bay
Cryptopleura ramosa					R	R	
Cutleria multifida (uncertain)					R	R	
Dasysiphonia japonica				0	F	OF	
Delesseria sanguinea		RO	RO	OR	0	ORO	
Desmarestia ligulata					0	0	
Desmarestia viridis					R	R	
Dictyopteris polypodioides		00	00	RR		RR	RO
Dictyota dichotoma		RO	RO	R	F	RF	ROOO
Dilsea carnosa		R	R				
Drachiella			OR				
Drachiella spectabilis							R
Ectocarpaceae	ON SARGASSUM				С	С	
encrusting algae indet.	PINK	00	00				CF
Erythroglossum laciniatum		0	0	0		0	FF
Filamentous green algae					С	С	
Foliose red algae						С	
Fucus serratus					0	0	
Furcellaria lumbricalis			0				
Gracilariales					R	R	
Halarachnion ligulatum			RR				
Halidrys siliquosa							R
Halopteris filicina		FOR	FOR	R		R	00
Halurus equisetifolius						R	1
Heterosiphonia plumosa		FF	FF	0	0	00	OORO

		Les Sept	North of Pea Stacks,	Pea Stacks,	Saint's Bay &	Cat Rock,	Fourquie de la
		Boues	Jerbourg Point	Jerbourg Point	Harbour	Les Hanois	Moye, Icart Bay
Hypoglossum hypoglossoides					R	R	R
Hypoglossum hypoglossoides (uncertain)		R	R				
Kallymenia reniformis		R	R		0	0	
Laminaria digitata					С	С	
Laminaria hyperborea		CS	CS	AR	A	ARA	AC
Laminaria ochroleuca		R	R	R	R	RR	00
Lomentaria articulata		0	0		OR	OR	
Membranoptera alata		0	0				
Meredithia		0	0				
Meredithia microphylla		0	0	00		00	000
Palmaria palmata					FO	FO	
Phycodrys rubens		F	F		0	0	
Phyllophora crispa				0		0	
Pterothamnion plumula				Р		Р	
Rhodymenia pseudopalmata		0	0				
Saccharina latissima					R	R	
Saccorhiza polyschides					OR	OR	
Sargassum muticum					A	А	
Schottera nicaeensis		0	0	F		F	R
Taonia atomaria							
Ulva flexuosa var. linziformis			R				
Ulva flexuosa var. linziformis	FLAT GUTWEED				F		
Ulva flexuosa var. linziformis	FOLIOSE				С		

	Les Sept	North of Pea Stacks,	Pea Stacks,	Saint's Bay &	Cat Rock,	Fourquie de la
	Boues	Jerbourg Point	Jerbourg Point	Harbour	Les Hanois	Moye, Icart Bay
Ulva intestinalis				F	F	
Vertebrata byssoides			FO	RO	FORO	0

Appendix 2 JNCC biotopes⁴ identified

Site name (right)	Cat Rock, Les Hanois	Les Sept Boues	Fourquie de la Moye, lcart Bay	Saint's Bay & Harbour	Pea Stacks, Jerbourg Point	North of Pea Stacks
Biotope Code (below)						
CR.HCR.XFa.SpAnVt	Х	Х	Х			Х
CR.HCR.XFa.SubCriTf			Х			
IR.HIR.KFaR.FoR	Х				Х	
IR.HIR.KFaR.LhypR.Ft		Х	Х			Х
IR.LIR.K.Sar				Х		
IR.MIR.KR.Ldig.Ldig				Х		
IR.MIR.KR.Lhyp.Ft				Х		
IR.MIR.KR.XFoR			Х			Х
SS.SCS.CCS	Х				Х	
SS.SCS.ICS		Х		Х		
SS.SMp.KSwSS						Х
SS.SSa.IMuSa			Х			

Circalittoral rock biotopes

CR.HCR.XFa.SpAnVt Sponges and anemones on vertical circalittoral bedrock (Cat Rock; Fourquie de la Moye; Les Sept Boues; North of Pea Stacks)

CR.HCR.XFa.SubCriTf Suberites spp. with a mixed turf of crisiids and Bugula spp. on heavily silted moderately waveexposed shallow circalittoral rock (Fourquie de la Moye)

Infralittoral rock biotopes

IR.HIR.KFaR.FoR	Foliose red seaweeds on exposed lower infralittoral rock (Cat Rock; Pea Stacks)
IR.HIR.KFaR.LhypR.Ft	<i>Laminaria hyperborea</i> forest with dense foliose red seaweeds on exposed upper infralittoral rock (Les Sept Boues; Fourquie de la Moye; North of Pea Stacks)
IR.LIR.K.Sar	Sargassum muticum on shallow slightly tide-swept infralittoral mixed substrata (Saint's Bay Harbour)
IR.MIR.KR.Ldig.Ldig	Laminaria digitata on moderately exposed sublittoral fringe bedrock (Saint's Bay Harbour)
IR.MIR.KR.Lhyp.Ft	Laminaria hyperborea forest and foliose red seaweeds on moderately exposed upper infralittoral rock (Saint's Bay Harbour)
IR.MIR.KR.XFoR	Dense foliose red seaweeds on silty moderately exposed infralittoral rock (Fourquie de la Moye; North of Pea Stacks)

Sublittoral sediment biotopes

SS.SCS.CCS	Circalittoral coarse sediment (Cat Rock; Pea Stacks)
SS.SCS.ICS	Infralittoral coarse sediment (Les Sept Boues; Saint's Bay Harbour)
SS.SMp.KSwSS	Kelp and seaweed communities on sublittoral sediment (North of Pea Stacks)
SS.SSa.IMuSa	Infralittoral muddy sand (Fourquie de la Moye)

⁴ JNCC (2015) The Marine Habitat Classification for Britain and Ireland Version 15.03 [Online]. [Accessed 2018-02-19]. Available from: jncc.defra.gov.uk/MarineHabitatClassification Seasearch Survey of Guernsey, June 2018

Acknowledgements

The Seasearch divers would like to thank all of those who helped us whilst we were on the island. Blue Dolphins Sub Aqua Club (Ian Jowitt and Terry Ozanne) very kindly took us out on their club RIB and showed us their favourite local dive sites (and cafés); the dive planning would not have been nearly as simple with their invaluable local knowledge and Terry's 'big blue book'. Andy Linehan took us all the way along the south coast to Les Hanois on a day which started (and ended) in thick fog, and managed to squeeze in a final dive on a morning of strong winds (and lumpy seas); he also lent us cylinders. Le Vaugrat campsite (below) once again provided a very pleasant environment for our base during the week. Sarnia Skin Divers provided a very efficient cylinder filling service so we could maximise our diving time. Many thanks to Laura Bampton from the Marine Biology Section of La Société Guernesiaise who organized the evening talk so we could promote Seasearch to local naturalists and divers (including visitors from Alderney Wildlife Trust who made a special trip over) and coped admirably when the audio-visual equipment refused to play ball. **Funding provided under the Biodiversity Partnership is very gratefully acknowledged.**



